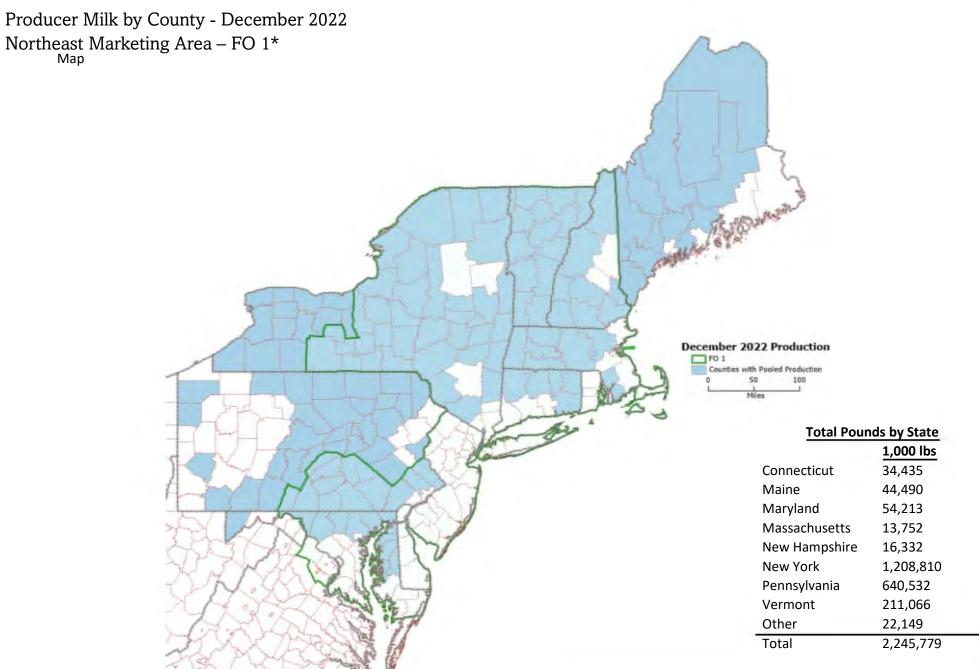
Producer Milk by County December 2022

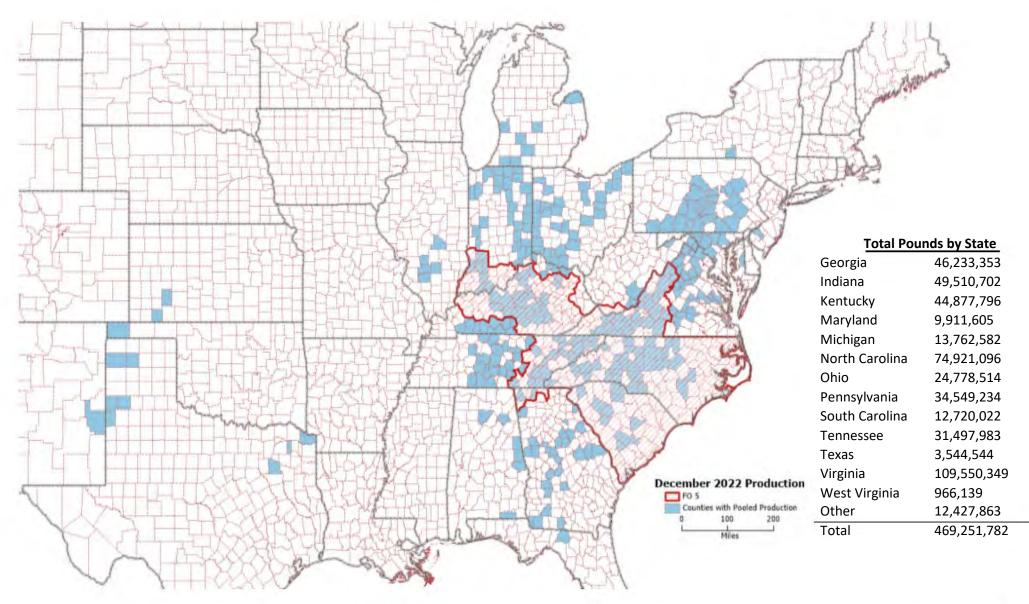
Maps Prepared by USDA – AMS – Dairy Program



Restricted states include: Delaware, Georgia, Indiana, Kentucky, Michigan, Minnesota, New Jersey, North Carolina, Ohio, Rhode Island, Virginia, West Virginia, Wisconsin

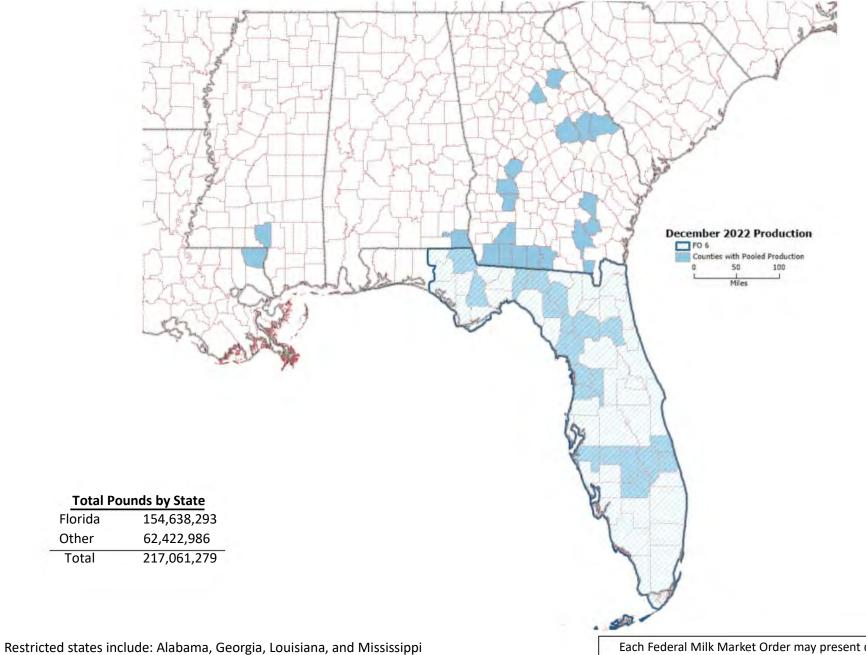
Each Federal Milk Market Order may present data differently while maintaining confidentiality. Differences among the maps reflect this. *FO 1 data are rounded to 1,000 pounds based on FO 1 reporting format.

Producer Milk by County - December 2022 Appalachian Marketing Area – FO 5



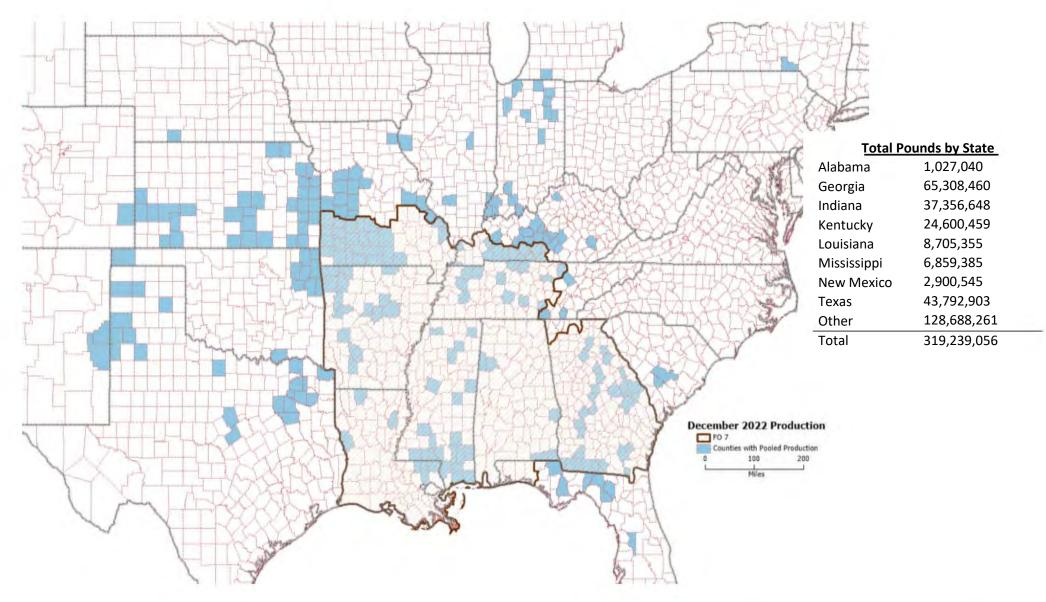
Restricted states include: Alabama, Florida, Illinois, Kansas, New Jersey, New Mexico, New York, Oklahoma

Producer Milk by County - December 2022 Florida Marketing Area – FO 6

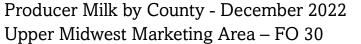


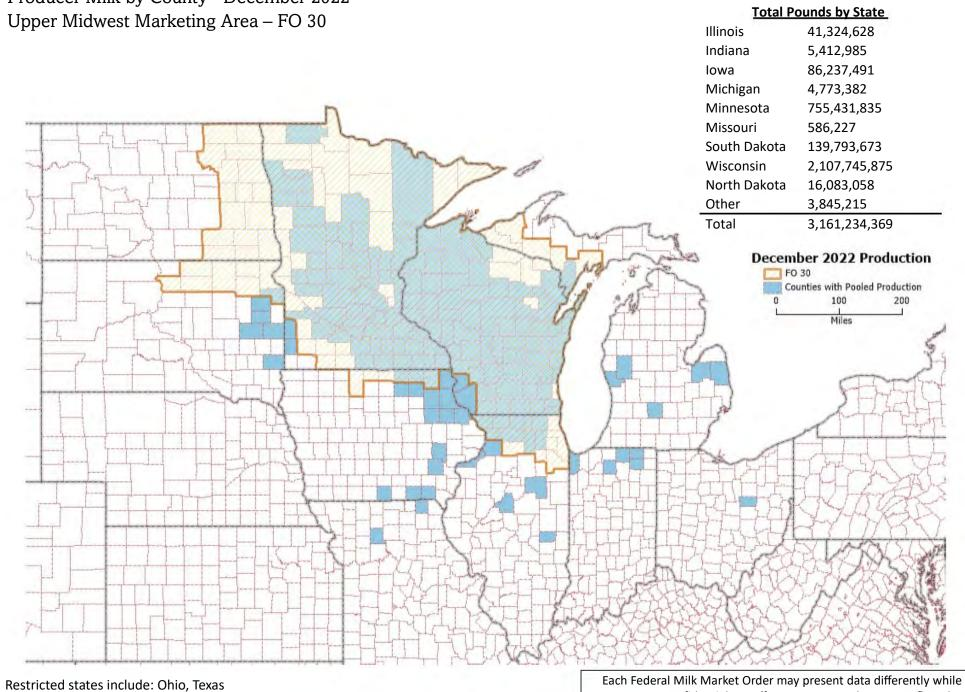
.....

Producer Milk by County - December 2022 Southeast Marketing Area – FO 7



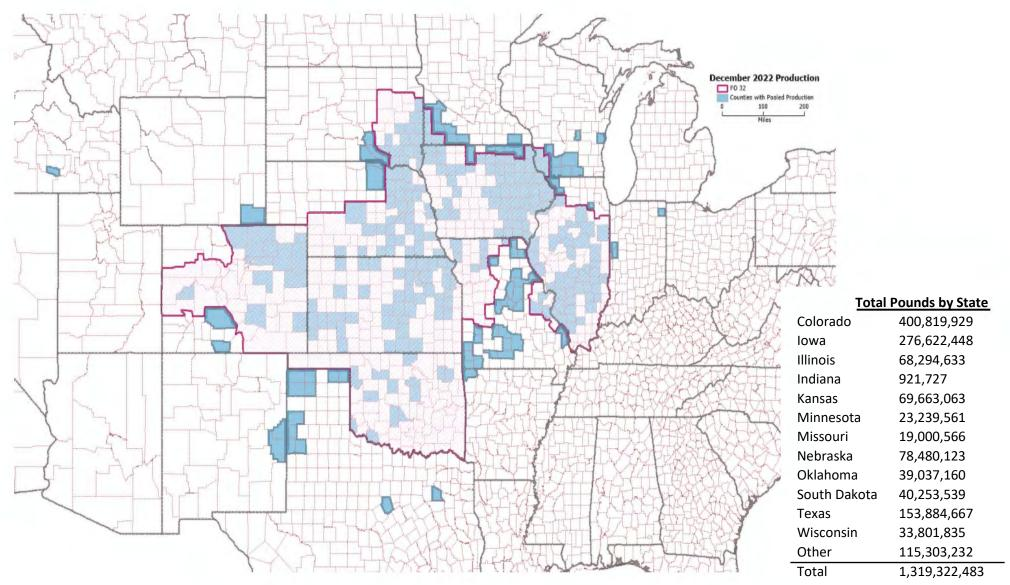
Restricted states include: Arkansas, Colorado, Florida, Illinois, Kansas, Michigan, Missouri, Nebraska, New York, Oklahoma, South Carolina, Tennessee





Prepared by USDA-AMS-Dairy Program

maintaining confidentiality. Differences among the maps reflect this.

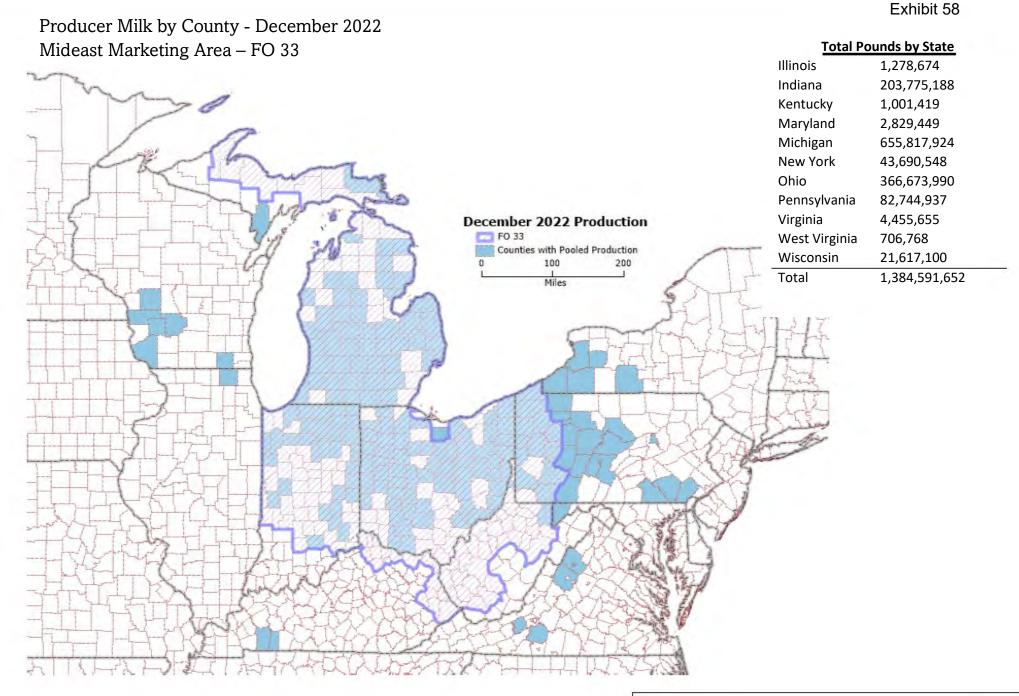


Each Federal Milk Market Order may present data differently while maintaining confidentiality. Differences among the maps reflect this.

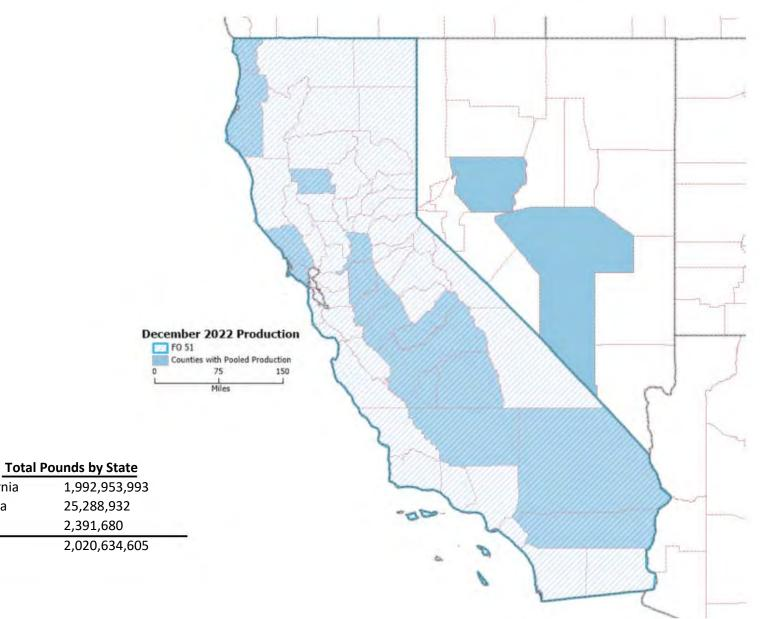
Restricted states include: Arkansas, Idaho, New Mexico, Wyoming

Prepared by USDA-AMS-Dairy Program

Exhibit 58



Producer Milk by County - December 2022 California Marketing Area – FO 51



Restricted states include: New Mexico, Oregon, Texas

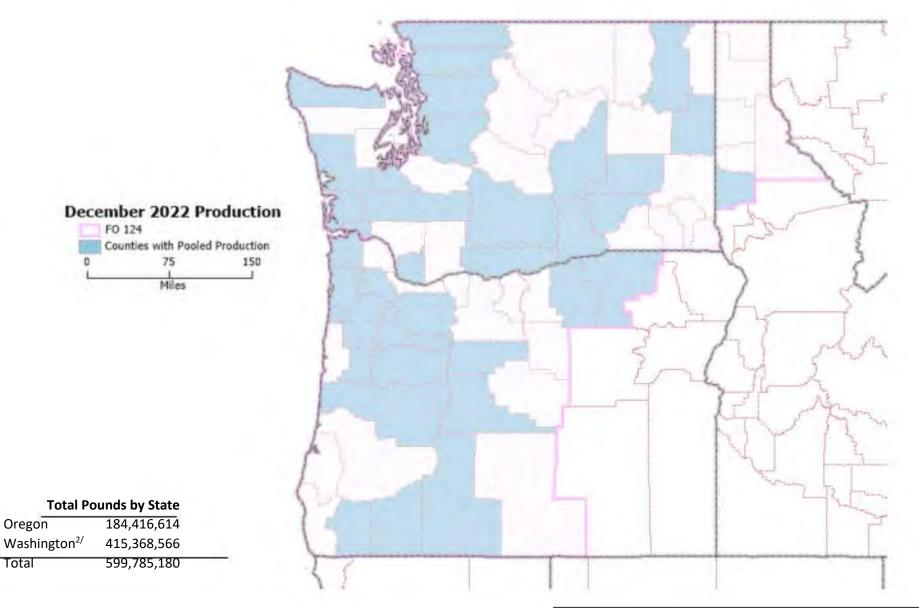
California

Nevada

Other

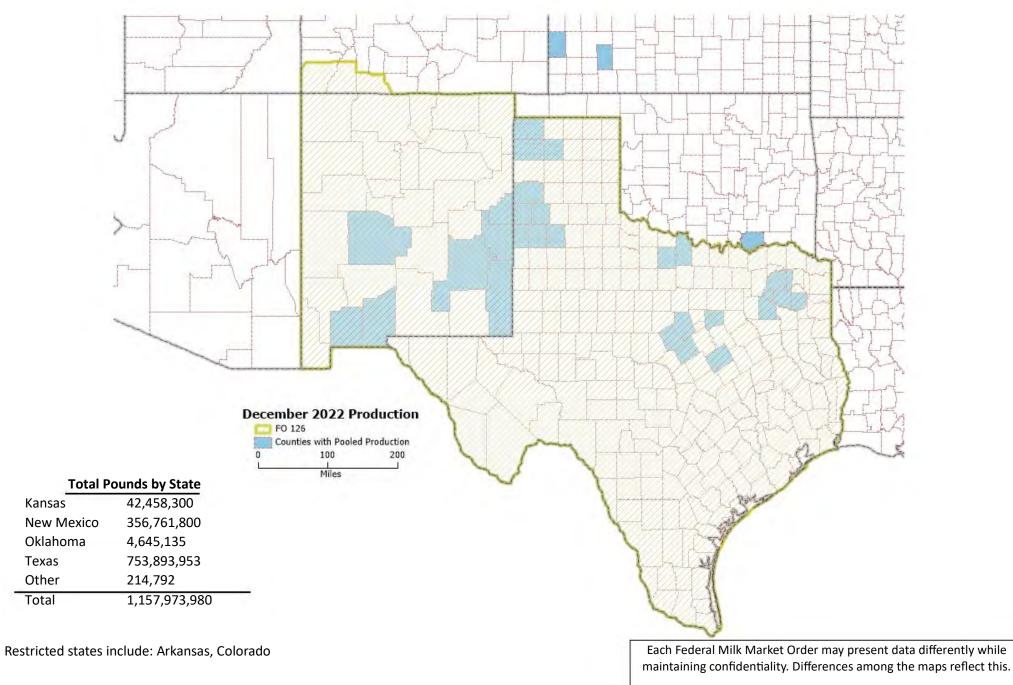
Total

Producer Milk by County - December 2022 Pacific Northwest Marketing Area – FO 124

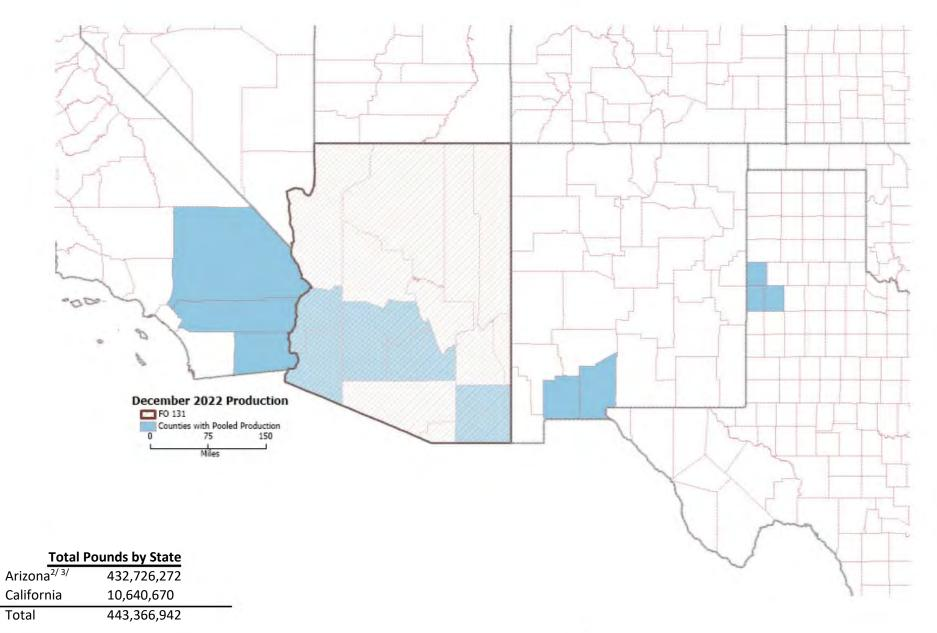


^{2/}Restricted ID included with WA

Producer Milk by County - December 2022 Southwest Marketing Area – FO 126



Producer Milk by County - December 2022 Arizona Marketing Area – FO 131



^{2/}Restricted TX included in AZ ^{3/} Restricted NM included in AZ Each Federal Milk Market Order may present data differently while maintaining confidentiality. Differences among the maps reflect this.

Prepared by USDA-AMS-Dairy Program